SPECIAL ROAD USE AGREEMENT CONTRACT

THE STATE OF TEXAS	}	WHOW ALL MEN BY THESE DESCRITS.
COUNTY OF UPSHUR	}	KNOW ALL MEN BY THESE PRESENTS:
Commissioner of Precinct No. it is necessary to use a portion which Commissioner has jurisc	Party, enter _3_, Upshoof Upshur diction and damage to	rs into an agreement with Upshur County ur County, and in order to get material to market County roads located in Precinct No3_, over obligation to maintain in good repair, and both said roads as a result of hauling on and over
First Party agrees to use only that	section of (1. described exact route, direction and miles in tenths)
7/10 mile on Spruce Road, ½ m	nile on Aspe	en Road
		2. ch a manner as not to block or interfere with i will be open to travel by the public at all
		3. otherwise repair said road, using its own eded, during the duration of time that First Partyfrom lands location in Precinct No. 3,
First Party agrees to put said ro commencement of hauling oper		4. to same condition as it was prior to the the part of First Party.
First Party agrees to POST PER County Commissioner's Court		5. NCE BOND in the amount of \$-0-, to Upshur performance of agreement.
granted him by Article 6716, V Commissioner by the terms of a	A.C.S., bu	6. iver by the Commissioner of the authority at the rights and authority granted the 6, V.A.C.S., are expressly reserved by the s to abide by the conditions above set forth.

First Party Signature
P.O. Box 360 Street or Box
LIODEN TX75563 City, State and Zip Code
903-826-8038 Telephone
DORIS MARTIN Timber Tract / Property Owner
Issued byLisa Tefteller Valid2/5/2025to5/5/2025

PERMIT ISSUED NOT TO EXCEED 90 DAYS UNLESS OTHERWISE NOTED

A COPY OF THIS PERMIT MUST BE IN EVERY TRUCK BEING USED

DRIVEWAY PERMIT APPLICATION

	TO: THE UPSHUR COUNTY COMMISSIONERS COURT COUNTY OF UPSHUR GILMER, TEXAS
	PRÉCINCT 2 DATE February 3, 2025
ng ga	Formal notice is hereby given thatJimmy Dineen, whose principal address is8142 Lakeside Dr, does hereby propose to place a driveway culvert within the ROW of County RoadLakeside Dr Proposed construction will begin, if approved, on or after the14th_ day ofFebruary, 2025 I,Jimmy Dineen, hereby attest that I have read the conditions set forth in this application and understand its contents. The culvertX will/ will not be placed by County equipment and personnel. This is aX new installation extension. SIGNATURE:
	APPROVAL OF PERMIT APPLICATION
	The Upshur County Commissioners Court offers no objection to the location on the right of way of your proposed driveway culvert for the address shown above. The proposed driveway structure will be a 15 "x 20" culvert.
	Recommended by Distriction
	APPROVED ON THIS Z DAY OF, 20_7:5

DRIVEWAY PERMIT APPLICATION

TO: THE UPSHUR COUNTY COMMISSIONERS COURT COUNTY OF UPSHUR GILMER, TEXAS

PRECINCT4	DATE January 30, 2025
Cliffoak Dr. Dallas, TX_, doe County Road 10728 Woodch after the 14th day of Feb have read the conditions set fort X will/ will not be place installation extension. SIGNATURE: 214-906-0643	hereby propose to place a driveway culvert within the ROW of ck Rd Proposed construction will begin, if approved, on or uary_, 20_25 I,Steve Martinez, hereby attest that I in this application and understand its contents. The culvert d by County equipment and personnel. This is aX_ new
	rs Court offers no objection to the location on the right of way of r the address shown above. The proposed driveway structure
Recommended by Dw. Har	<u> </u>
APPROVED ON THIS 2	AYOF

APPROVAL

TO: JHF Engineering, PLLC	DATE February 3, 2025
8738 FM 225 S	
Languilla TV 75667	

The Upshur County Commissioners Court offers no objections to the location on the right-of-way of your proposed <u>1-6" & 2-8" steel line</u> across <u>Shag Bark Road</u> as shown by accompanying drawings and notice dated <u>1/12/2024</u>, except as noted below:

N/A

It is expressly understood that the Upshur County Commissioners Court does not purport, hereby, to grant and right, claim, title, or easement in or upon this county road; and it is further understood that in the future should for any reason Upshur County need to work, improve, relocate, widen, increase add to or any manner change the structure of this right-of-way line, this line, if affected, will be moved under the direction of the Upshur County Engineer and shall be relocated at the complete expense of the owner. Upshur County shall be notified a minimum of 48 hours prior to the beginning of any work.

All work on the county right-of-way shall be performed in accordance with the County Engineer's instructions. The installation shall not damage any part of the highway and adequate provisions must be made to cause minimum inconvenience to traffic and adjacent property owners. Special specifications for placing this line are as follows:


- 1. All ground lines are to be installed a minimum of 36 inches below the flowline of the adjacent drainage or borrow ditch.
- 2. All excavations within the right-of-way and not under surfacing shall be backfilled by tamping in 6 inch horizontal layers. All surplus material shall be removed from the right-of-way and the excavation finished flush with surrounding natural ground.
- 3. Lines crossing under surfaced roads and under surfaced cross roads within the right-of-way shall be placed by boring. Boring shall extend from crown line to crown line.
- 4. All lines under roads carrying pressure in excess of 50 psi shall be enclosed in satisfactory casing extending from right-of-way line to right-of-way line. Pipe used for casing may be of any type approved by the County Engineer and shall be capable of Supporting the load of roadbed and traffic and shall be so constructed that there will be no leakage of any matter through the casing for its entire length. Inside diameter of casing shall be at least 2 inches greater than the largest outside diameter of carrier pipe, joint or couplings. (Encasement is not required on lines installed 48 inches or greater below flowline.)
- 5. All lines, where practicable, shall be located to cross roadbed at approximately right angles thereto. No lines are to be installed under or within 50 feet of either end of a bridge unless approved by the County Engineer in writing. No lines shall be placed inside any culvert or within 10 feet of the closest point of same.
- 6. Parallel lines will be installed as near the right-of-way lines as is possible and no parallel line will be installed in the roadbed or between the drainage ditch and roadbed unless approved by the County Engineer in writing.
- 7. Overhead lines will have a minimum clearance of 18 feet above the road surface at point of crossing.
- 8. Operations along roadways shall be performed in such a manner that all excavated material be kept off the pavements at all times, as well as all operating equipment and materials. Do not use equipment or installation procedures which will damage any road surface or structure. The cost of any repairs to road surfaces, roadbed, structures or other right-of-way features as direct result of this installation will be borne by the owner of this line.
- 9. Barricades, warning signs, lights and flagmen, when necessary, shall be provided by the contractor or owner. One half of the traveled portion of the road must be open to traffic at all times. All traffic control shall be in accordance with the requirements of the current version of the Texas MUTCD.
- 10. Utility company shall install adequate erosion control measures for any excavation work being performed.

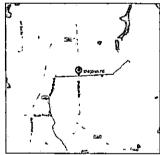
A. an 1 -

APPROVED:	APPROVED:	
Road Administrator	Chairperson, Upshur County Commissioners Cou	urt
V	Revised 11/30/10	

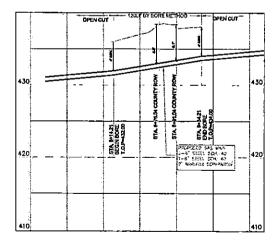
NOTICE OF PROPOSED INSTALLATION PIPE AND/OR UTILITY LINES

						DATE:	2/3/2025		
	c/o UPS UPSHU P. O. B	HUR COUNT R COUNTY R	OMMISSIONEF Y ENGINEER OAD & BRIDG			EXPIRES:			
			Sabine Oil & G	∂as	2-8" & 1	-6" steel		•	
Shag Bark	Formal notic Road as follows		en thatpro	poses to bo	ore a	line within	n the right-of-way	y of County Road	i
	Shag Bark		pelines will be i				iteel pipeline cr vith a minimum		
	The utility c Bark Road.		on is approxima	itely 2000'	south o	f the interse	ection of FM 14	04 and Shag	
•									
	attached to t	his notice. The	n of the proposed e line will be con nce with current	structed and	d maintai	ned on the C	fully shown by the county right-of-w	hree copies of dra ay as directed by	wings the
		of this line wil		er the	_ day of _	, 20	and will be o	completed within	<u>90</u>
				***	1	IUC Casica	ering, PLLC		
				Firm _ By _		lake Fears,			
				Title _	F	Professiona	l Engineer		
				Address _		3738 FM 22 aneville, T		,	
	NOTE: 1.	This form to b	e submitted in t	riplicate for	each pro	posed install	ation.		
	2.	The permit sh	all be in effect w	ntil the utili	ty line is	removed fro	m the right of wa	ıy.	
	3.	intorm the Co	unty Engineer if	MOLK IR HOL	r combice	CA ATHIRT IIII	A STIFF.		









- PIPELINE SPECFICATIONS:

 1. ALL VIELDING AND WELDER QUALIFICATION TEST SHALL BE INSTRUCT
 ACCORDANCE WITH AN STANDARD TIDE, LATEST EDITION AND THE ASURE ESTA
 TRANSPORTATION SWELDER FOR LOUID HYDROCARBONS AND OTHER LIQUIDS,
 LATEST EDITION. WILL BE STEEL RESET ON ALEXY MIT, OR ASSY GO 70.3227

 1. THE WALL THEORIESS WAS ESTEEL RESET ON ALEXY MIT, OR ASSY GO 70.3227

 1. THE WALL THEORIESS WAS GOLDLANED UNBING EMPLOYER FORMING, USHIO A
 DESIGN FACTOR OF A SYMMA SCILLANED UNBING EMPLOYER FORMING, USHIO DEFENDED, FORTICTION WILL BE EMPLOYED THROUGHOUT THE PREJINC, USING
 DEFENDED STOUTON WILL BE EMPLOYED THROUGHOUT THE PREJINC, USING
 DEFENDED STOUTON. OF DIR ANGLED GOLDSIAW WILL BAY ROYED AND
 ATTENDED THE BEFFIT, DESIGN, CONSTRUCTION, OPERATICAL UMBRITEMANCE, CR
 STANDING OF THE BEFFIT, DESIGN, CONSTRUCTION, OPERATICAL LUBRITEMANCE, CR
 STANDING OF THE BEFFIT, DESIGN, CONSTRUCTION, OPERATICAL LUBRITEMANCE, CR
 STANDING OF THE BEFFIT OF THE MECHANICAL BRILL.

LEGEND					
	EXISTING WATER LINE	1 FH			
····	ENGLISH AVERS HATAE		PROPORCE FOR HTCHART		
—	ENGINE WATER WETER MEX		PROPOSED NATES METER		
الأسايان			PROPORED WATER VALVE		
	ENGINEER FREE SPECIAL CO.	2W	PROPOSED FAITER		
, 6—⊡ v•	COMPAGE LIGHT POLICE (SPICELL)		PROPUGED SENSO		
G + 0 tr	EXECUTED THOSE BOTHERS		PROPOSED SEVER MANGE		
0.00	EXISTRAC POWER POLIS		PROPOSED TELEFACING		
— ————————————————————————————————————	EXET. BASE AND (COATS INVOICE)	—— BEC ——	PROPOSITO ELECTRO		
— wu	COMPAG GANGARY SCHOOL	CAAB	PROFESSION SAN		
	CONCRETE STORY DEAR PER	▶ œu	PROPURED GAS METER		
	EUTON GALLING	D- ow	EXISTRA GAS VETEX		
<u> </u>	DOS THE VERNAGONO TRANSPORT				

F ENCINEERING, PLLC. ENGINEERS LAND PLANNERS STORE IN IN STAFF AND POLYMERS THE IN. THE IN. P. STAFF AND POLYMENTS. JHF

CAMP LANDER PAD	Crown Country I Com	

DATE 14007 SHEET No. U101

SPECIAL ROAD USE AGREEMENT CONTRACT

THE STATE OF TEXAS } KNOW ALL MEN BY THESE PRESENTS:
COUNTY OF UPSHUR }
The undersigned, <u>Belote Trucking</u> , hereinafter referred to as First Party, enters into an agreement with Upshur County Commissioner of Precinct No. <u>2</u> , Upshur County, and in order to get material to market it is necessary to use a portion of Upshur County roads located in Precinct No. <u>2</u> , over which Commissioner has jurisdiction and obligation to maintain in good repair, and both parties being aware of possible damage to said roads as a result of hauling on and over same, enter into the following agreement:
1. First Party agrees to use only that section of (described exact route, direction and miles in tenths)
Zinnia Rd-approximately 4 miles
2. First Party agrees to use its vehicles in such a manner as not to block or interfere with other traffic on said road, so that said road will be open to travel by the public at all times.
3. First Party agrees to grade, maintain and otherwise repair said road, using its own equipment, labor and materials, if any needed, during the duration of time that First Party is <u>logging</u> from lands location in Precinct No. 2, Upshur County.
4. First Party agrees to put said road back into same condition as it was prior to the commencement of hauling operations on the part of First Party.
5. First Party agrees to POST PERFORMANCE BOND in the amount of \$-0-, to Upshur County Commissioner's Court to insure performance of agreement.
6. Nothing herein shall be construed as a waiver by the Commissioner of the authority granted him by Article 6716, V.A.C.S., but the rights and authority granted the Commissioner by the terms of Article 6716, V.A.C.S., are expressly reserved by the Commissioner in the event First Party fails to abide by the conditions above set forth.

1404 Highway 59

Street or Box

Queen City, TX 75572 City, State and Zip Code

903-796-3193 Telephone

David Griffith

Timber Tract / Property Owner

Issued by Amanda Sullivan Valid 2/4/25 to 5/4/25

PERMIT ISSUED NOT TO EXCEED 90 DAYS UNLESS OTHERWISE NOTED

COPY OF THIS PERMIT MUST BE IN EVERY TRUCK BEING USED

A TEMPORARY CULVERT MUST BE INSTALLED IN DITCH BEING **USED FOR ACCESS TO LAND**

DRIVEWAY PERMIT APPLICATION

TO: THE UPSHUR COUNTY COMMISSIONERS COURT COUNTY OF UPSHUR GILMER, TEXAS

PRECINCT _	<u>2</u>	DATE February 11, 2025	
Formal notice	is hereby given t	hat Tony Hayden, whose principal address is 10331	
Sumac Rd ,	does hereby prop	ose to place a driveway culvert within the ROW of County Ro	ad
Sumac .	Proposed construc	ction will begin, if approved, on or after the 14th day of	
February	, 20 <u>25</u> . I, <u>To</u>	onv Havden , hereby attest that I have read the conditions set	.
forth in this a	pplication and unc	lerstand its contents. The culvert X will/ will not be place	.ced
	uipment and perso	onnel. This is a X new installationextension.	
SIGNATURE	/01/	an Sderydla	
TELEPHONE	3: <u> </u>		